







# AUSTIN LIGHT RAIL: Community Engagement Report

COMMUNITY DIALOGUE MARCH 21 - MAY 2, 2023









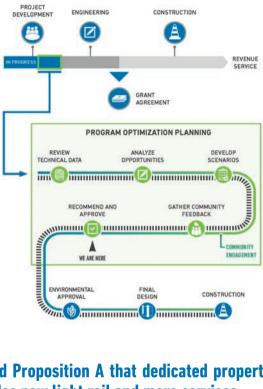




# **Key Insights**

# Top Community Feedback Themes: Supported the advancement of a light rail project that moves Austinites where they need and want to go Prioritized Mobility, Customer Service, and Access to Opportunities Focused on greater coverage, seamless integration with other transportation options, expandability of the system and affordably reaching key destinations.

• Explored endpoint alternatives, expressed sentiments related to environmental impacts and benefits, and land use and housing.



### **Austin Light Rail Background**

In November of 2020, Austin's voters overwhelmingly approved Proposition A that dedicated property tax to support Project Connect, a transit system plan that includes new light rail and more services.

### **Light Rail Implementation Plan**

The Austin Transit Partnership (ATP) has worked with our community to develop options for a Light Rail Implementation Plan that can be delivered within budget while honoring the goals and values of Austin voters.

## **Dialogue Results In Better Light Rail**

Community dialogue is central to the success of Austin Light Rail. On March 21, 2023, ATP presented five light rail plan options to our community that aligned with the community's values and needs. This launched a six-week engagement process that provided our community opportunities to learn about the light rail project and comment on the options. In partnership with the Project Connect team at the City of Austin and CapMetro, ATP staff made strides towards reaching priority populations, increasing outreach and education about the Austin Light Rail Implementation Plan, and receiving valuable feedback on the options presented.

### **Prioritizing Community Values & Guiding Principles**

Community values criteria coupled with overarching guiding principles were used to categorize community feedback into themes and gather insights to inform the first phase of the light rail project.

# **Table of Contents**



**TOP THEMES, VALUES, AND PRINCIPLES** 

- 2 SECTION 2: HOW WE LED ENGAGEMENT STRATEGY, ACTIVITIES, AND STATISTICS
- 3

SECTION 3: HOW WE ANALYZED THE FEEDBACK PROCESS AND DEMOGRAPHIC INSIGHTS

**SECTION 4: WHAT WE HEARD** COMMUNITY FEEDBACK ON LIGHT RAIL OPTIONS



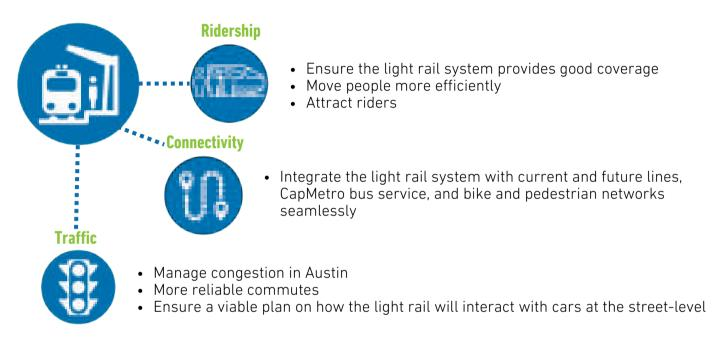




### SECTION 1: COMMUNITY FEEDBACK THEMES



### Mobility and Customer Experience: Light Rail should provide convenient and good transit service.



# Access To Opportunities: Light Rail should make meaningful connections, especially for the people who need them most.







### **SECTION 1: COMMUNITY FEEBDACK THEMES**

# **Additional Community Feedback**

1			
	_	_	
	_	_	
	_		
	_		
			_

Community comments explored additional endpoint alternatives, expressed sentiments related to environmental impacts and benefits, and land use and housing. Community questions arose on ridership data, costs and financing plan, and expandability of the system. <u>www.atptx.org/faqs</u>

# Land Use and Housing: Light Rail should create links between affordable/attainable housing and transit



- Serve existing and planned affordable housing units
- Land use adjacent to light rail should support higher ridership
- Support Equitable Transit-Oriented Development plans

# **Environmental Benefits:** Light rail has both potential impacts on sensitive environmental resources and provides benefits for climate change



- Transit presents environmental advantages
- Mode-shift opportunities have a positive impact on climate change



# 2

### SECTION 2: HOW WE LED ENGAGEMENT



### **Priority Populations Guided Engagement**

ATP is committed to engaging directly with "priority populations," or communities most likely to be impacted by Project Connect. Last May, ATP assessed previous Project Connect engagement efforts and identified outreach gaps in the following priority populations:

- Youth (ages 18-24)
- Spanish-speaking communities
- Black and Latino communities
- People with disabilities
- Low-income communities

# communities. The process must also include a mechanism to report back to the community about how feedback was used, in accordance with section 3.2.3 and 3.2.4 of this document.

- 3.2.2 <u>Priority Populations</u>. The communities most likely to be impacted by Project Connect, also referred to as priority populations, that shall be prioritized in the community engagement process are the following:
   BiPCC communities (Black people, Indigenous people, and people of color):
   Women, trans, and non-binary individuals;
   Individuals with disabilities;
   Families of all kinds;
   Members of the LGBTQUA+ community;

  - Ammers of all kinds;
     Members of timiligrant and/or undocumented communities;
     Members of the LGBTQLA+ community;
     Youth and students, especially those who are cost-burdened or severely cost-burdened, based on federal guidelines;
     People who are cost-burdened and severely cost-burdened, based on federal guidelines; guidelines; Members from culturally and linguistically diverse communities, Renters and the unboused;

  - Renters and the unhoused; Senior homeowers; Healthcare workers and educational providers; Businesses and property owners along the routes; Individuals who were previously incarcerated; Individuals primarily dependent on transit for transportation needs; Small businesses ownerd and/or operated by BIPOC, women, people with disabilit and members of LGBTQIA+ community; Cemmunity, neighborhood, creative, cultural, labor, and nonprofit organizatio and networks of coal uptive community; Community, neighborhood, creative, cultural, labor, and nonprofit o particularly those serving communities most likely to be impacted by Proj
- 32.3 <u>Community Engagement Guiding Principles.</u> The Parties shall utilize the following guiding principles in the planning and execution of community engagement work:
   Continue creating in person and virtual opportunities for priority populations to engage meaningfully in, and provide feedback on, all aspects of the Project Connect

### Focus Groups Prioritized Community Values For Light Rail

The engagement strategy evolved to adjust and increase the quantity and quality of interactions with priority populations to respond to the outreach gaps. Focus group participants self-identified as a member of a priority population group mentioned above.

ATP conducted 11 Light Rail Focus Groups between December 2022 and January 2023 in advance of the public launch of light rail options.



- Engage with Priority **Populations**
- Receive Community Values Criteria feedback
- Evaluate perceptions on key destinations that light rail could serve



### **Focus Group Results**

Participants indicated the project team should prioritize:

- Access to Opportunities
- Affordability Benefits
- Who we serve
- Connectivity
- Traffic

### Light Rail Alternative Options Selected Based On Priority Community Values

Following the conclusion of the focus groups, ATP Community Engagement team provided data collected during the community values exercise to the Engineering & Planning teams to incorporate the feedback (along with previous feedback) into the analysis of feasible option alternatives for Austin's first light rail project.



### **SECTION 2: HOW WE LED ENGAGEMENT**

# Values and Principles Guiding Engagement 🔗

When combined, core community values and guiding principles formed the framework for how ATP analyzed feedback to identify community priorities.

Guiding

Principles

### Community Values Criteria

Reflect goals rooted in the Austin Strategic Mobility Plan, Climate Equity Plan, and other previous documents in the criteria that will be applied to our work.

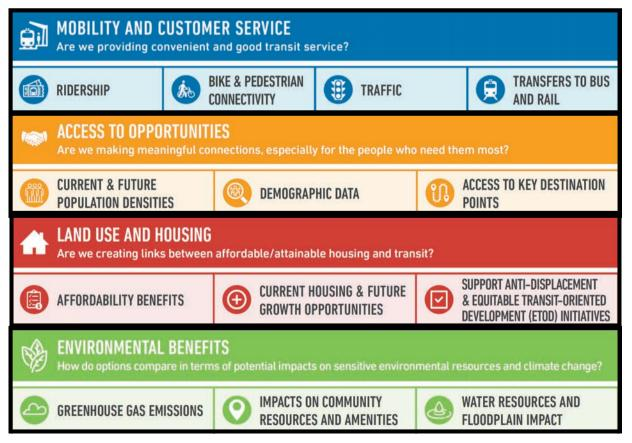
+

Build equity, sustainability, and accessibility into community outreach to priority populations and the overall decisionmaking processes at ATP.



Analyze and prioritize the principles and values most important to our community and incorporate feedback into the staff recommendation for the Light Rail Implementation Plan.

### **Community Values Criteria**





### SECTION 2: HOW WE LED ENGAGEMENT

# Engagement Activities & Highlights 🎑



On March 21, 2023, ATP unveiled five light rail plan options to the community that aligned with community values and needs. This launched a six-week community dialogue process from March 21 through May 2, allowing the community the opportunity to comment on the options.

### In-Person Open House Participation

532 people attended March 21st Austin Light Rail Open House and provided 423 handwritten comments



### **Bus Stop/Train Station Outreach**

Outreach occurred at 45 unique locations around Austin connecting with 3,469 people



### Virtual Community Update

On April 6, ATP staff presented to 149 community members and answered more than 90 questions live



### Virtual Open House Participation

Over 19,000 views, ~2,000 participants, and over 5,049 comments received on the site



### Community Conversations, Events, and Boards,

### **Commissions and Committees**

Adopting a "say yes" policy to any group or individual who asked for a meeting, ATP participated 90+ events during the six-week dialogue period.



# Priority populations and broader engagement tactics included:

- Virtual Open House and virtual meetings in English and Spanish
- Media engagement in English and Spanish-language markets
- Partnered with community groups to support deeper connections with priority populations
- Spoke to core transit riders through outreach at bus stops and train stations
- Attended meetings in community spaces and public events
- Partnered with City Council Members to engage with their constituents
- Presented to City of Austin Boards and Commissions and CapMetro and ATP Committees
- Ensured access to ATP staff for all questions via email, phone, in person, etc.



### **SECTION 2: HOW WE LED ENGAGEMENT**

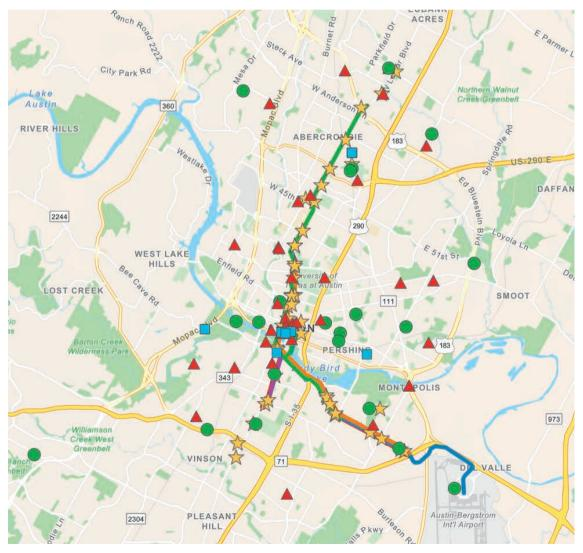
Engagement Map



- Boards, Commissions, and Committees
- Community Conversation
- Community Event
- ★ 🛛 Bus Stop / Train Stop Outreach

### 8,000+ Direct Interactions

Includes interactions with attendees counted at in-person outreach events, bus/train stop outreach, and selfreported virtual open house participants.



Map shows community interactions conducted between March 21, 2023 and May 2, 2023. See Appendix (A2-A4) for more information on engagement locations and data by zip code.

### https://tinyurl.com/lightrailoutreachmap





### **SECTION 2: HOW WE LED ENGAGEMENT**

# Engagement By The Numbers: Reaching Community 🎬

In partnership with the Project Connect team at the City of Austin and CapMetro, ATP staff made strides towards reaching priority populations, increasing outreach and education about the Austin Light Rail Implementation Plan, and receiving valuable feedback on the options.

### **IN-PERSON ENGAGEMENT** 000 8,000+ PEOPLE ENGAGED 5,600+ TOTAL COMMENTS G ACTIVE BUS STATION AND TRAIN ENGAGEMENT STATION OUTREACH ACTIVITIES LOCATIONS OVERALL E-NEWSLETTER STATS **TOTAL RECIPIENTS ₩42K+** REACHED TEXT MESSAGE RECIPIENTS 57.2% AVERAGE UI OPEN RATE **AVERAGE UNIQUE** WEBSITE



### MULTILINGUAL COMMUNICATIONS



# **OVERALL SOCIAL MEDIA STATS**



2



# 3 SECTION 3: HOW WE ANALYZED THE FEEDBACK Comment Analysis Process & Demographic Data Insights Comment Comments Analysis Process & Demographic Data Insights During the six-week community dialogue period, ATP collected and coded all comments. A qualitative analysis of self-identified demographic data identified emerging themes. 1 Comments Coded To Themes 2 Addressed Multiple Themes In Single Comment 3 Determined Patterns Through Qualitative Data Analysis 4 Qualitative Analysis of Self-Identified Demographic Data

Demographic information provides a limited snapshot of what different communities are saying about light rail. For example, roughly only half of the Virtual Open House participants provided their race/ethnicity, and about a third provided their income. ATP will continue to actively explore ways of collecting demographic data in future engagement efforts.

### Priority Themes from Self-Identified Black, Indigenous, People of Color Participants

### 744 comments:

- Top themes: Access, Airport, Connectivity, Cost, and Ridership.
- Top community values: Access to Opportunities; Mobility and Customer Service.
- Support for options that served the most locations and carried the most riders.
- Feedback was split about reaching the airport during the first phase of the light rail.

### Priority Themes from Self-Identified Low-Income\* Participants

### 547 comments:

- Top themes: Airport, Access, Connectivity, Cost, and Ridership.
- Top community values: Access to Opportunities; Mobility and Customer Service
- Support for options that served the most people and focused on connections for bicyclists, pedestrians, bus transit, and overall system connections.
- Extending light rail to the airport to increase access to East Austin was a common theme.

### Priority Themes from Current Transit Rider Participants

### 3,355 comments:

- Top themes: Airport, Access, Connectivity, Ridership, and Downtown.
- Top community values: Access to Opportunities; Mobility and Customer Service.
- Identified the airport and downtown as key destinations.
- Support for options that had larger coverage, served the most people, provided frequent service, and the need for multimodal connections and bus connectivity.

### www.atptx.org

(\*household incomes below \$73,000 or individual incomes below \$43,000)





**SECTION 4: WHAT WE HEARD** 

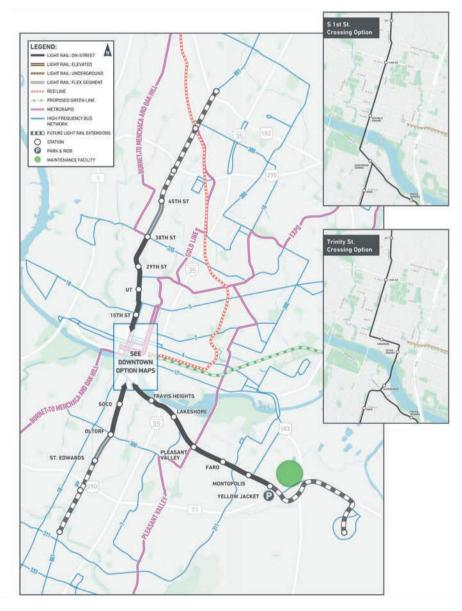
# **Community Feedback On Light Rail Options**



### **On-Street: 38th To Oltorf To Yellow Jacket**

# Community feedback on this option included:

- Support for connecting to existing rail and bus service.
- Need for access to key destinations and areas of town, including South Austin, Downtown and the University of Texas.
- Concerns about how the on-street option could impact and delay vehicle traffic.
- Feedback also included expanding the line past Yellow Jacket Lane to the Airport and expanding the line further north and south.
- On-street light rail was seen as more affordable and providing more connectivity to the community.
- Trinity Street river crossing allows for connection to the east side of Downtown, the Convention Center, Rainey District, current and future jobs centers and housing, transit connections, and opportunities for future expansion; concerns around traffic and construction impacts.
- 1st Street river crossing allows for connections to Auditorium Shores, Long Center, Republic Square, and Zilker Park; concerns around traffic impacts and visual impacts over Lady Bird Lake.
- BIPOC/Low-Income/Transit Riders supported this option because of ridership, access, and connectivity.





4

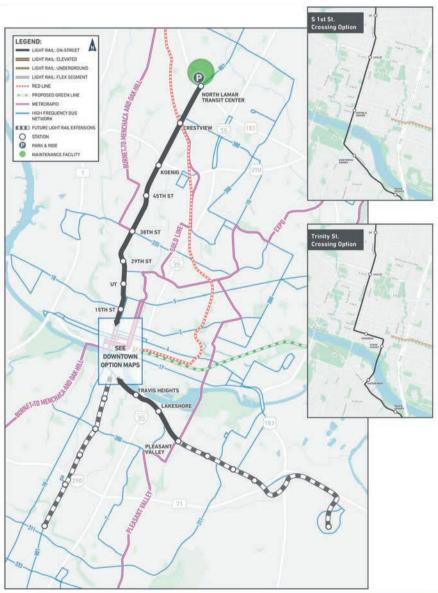
**SECTION 4: WHAT WE HEARD** 

# **Community Feedback On Light Rail Options**



### **On-Street: North Lamar Transit Center To Pleasant Valley**

- Consistent comments highlighting high ridership numbers and the ability to connect North Austin with Downtown and East Austin.
- Concerns around lack of access for South Austin.
- Feedback also included expanding the line past Yellow Jacket Lane to the Airport and expanding the line south.
- On-street light rail was seen as more affordable and providing more connectivity to the community.
- Trinity Street river crossing allows for connection to the east side of Downtown, the Convention Center, Rainey District, current and future jobs centers and housing, transit connections, and opportunities for future expansion; concerns around traffic and construction impacts.
- 1st Street river crossing allows for connections to Auditorium Shores, Long Center, Republic Square, and Zilker Park; concerns around traffic impacts and visual impacts over Lady Bird Lake.
- BIPOC/Low-Income/Transit Riders supported this option for connectivity, access, and ridership.







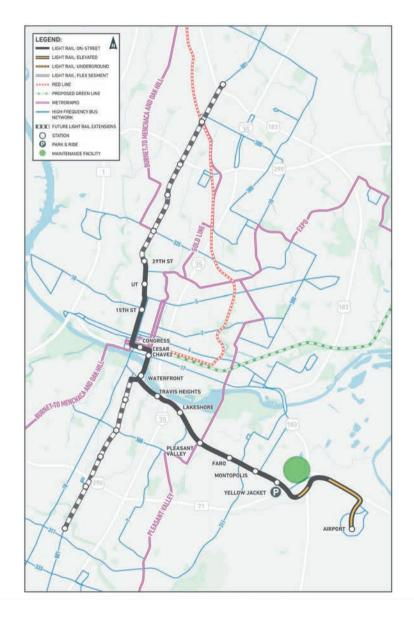
**SECTION 4: WHAT WE HEARD** 

# **Community Feedback On Light Rail Options**



### **On-Street: 29th To Airport**

- Comments around the importance of getting to the Airport, and connecting the Airport with Downtown and other transit connections such as the Red Line.
- On-street rail feedback was seen as more affordable and providing more connectivity to the community.
- This option was the most frequently discussed, and further analysis of all option comments showed a strong preference for reaching the Airport as a key destination.
- BIPOC/Low-Income/Transit Riders shared concerns over costs, ability to phase, and lack of access to other destinations; however, there was also support for reaching the airport.







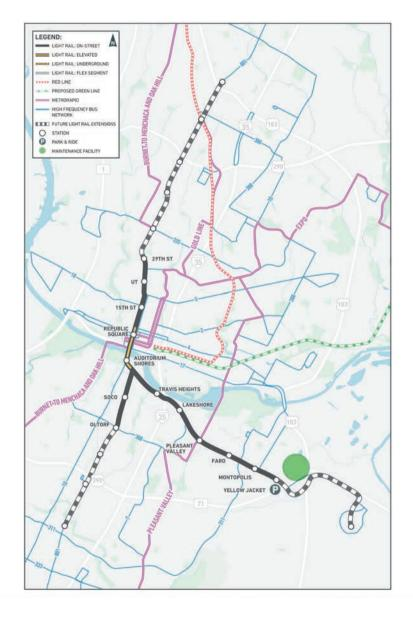
**SECTION 4: WHAT WE HEARD** 

# **Community Feedback On Light Rail Options**



### Partial Elevated: 29th To Oltorf To Yellow Yacket

- Access to key destinations, connectivity, and ridership as important.
- Additional concerns about cost and phasing were raised.
- Feedback also included expanding the line past Yellow Jacket Lane to the Airport and expanding the line further north and south.
- Elevated light rail was seen as more affordable than underground and faster than on-street.
- BIPOC/Low-Income/Transit Riders had concerns with connectivity, access, and ridership, as well as support related to operations and safety.







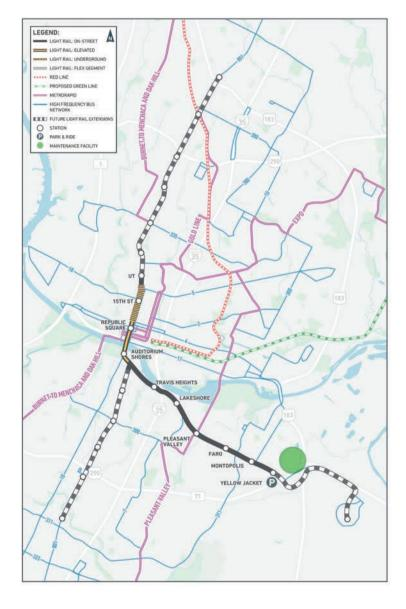
**SECTION 4: WHAT WE HEARD** 

# **Community Feedback On Light Rail Options**



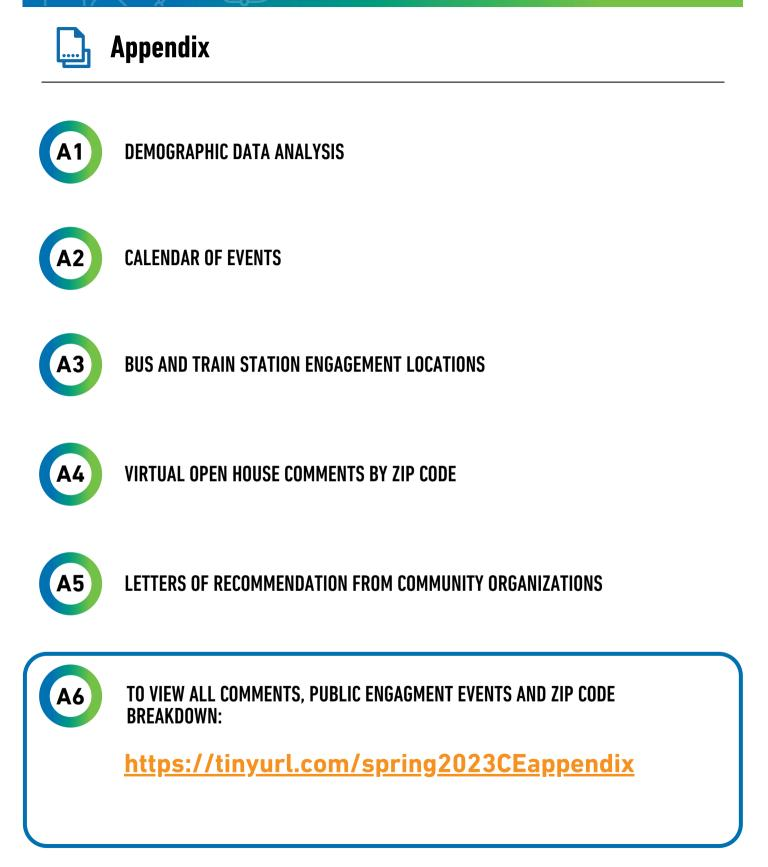
### Partial Underground: UT To Yellow Jacket

- Concerns about cost, phasing, and ridership impacts.
- Lack of access to key destinations in South Austin was mentioned frequently.
- Feedback also included expanding the line past Yellow Jacket Lane to the Airport and expanding the line further North.
- Consideration that this would increase safety, reduce noise, and improve the aesthetics of the city.
- BIPOC/Low-Income/ Transit Riders supported this option for better operations and expressed concerns over not reaching the airport and low ridership.







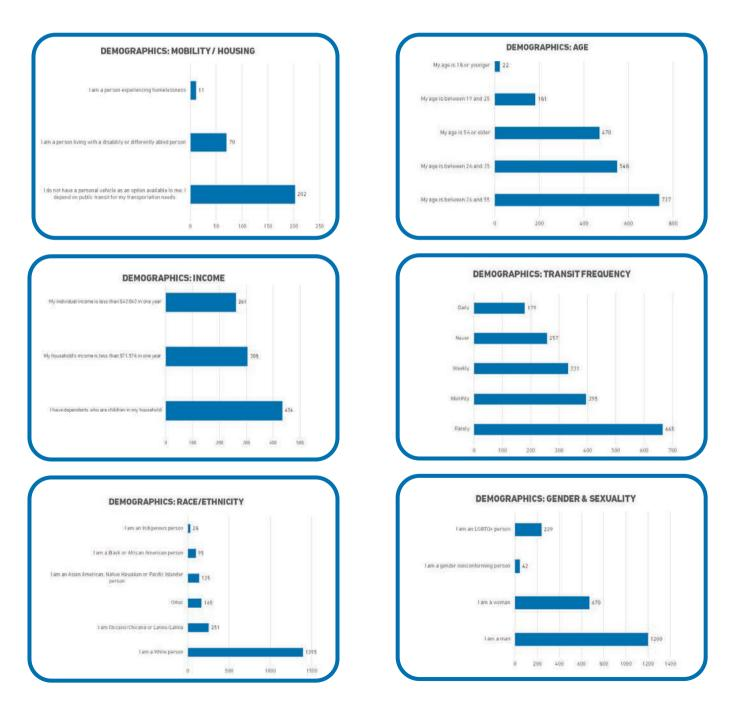






# **Demographic Data Analysis**

Demographic information was requested, but not required, throughout the community dialogue period to inform ATP about who we were hearing from. The following charts shows the demographic information, household income, and transit behaviors of individuals who participated in the Virtual Open House and chose to answer at least one demographic question.





### AUSTIN LIGHT RAIL COMMUNITY DIALOGUE EVENTS March 21 – May 2

DATE	EVENT	EVENT TYPE	LOCATION
3/21	In-Person Open House	Community Event	Austin Central Library, 710 W Cesar Chavez, 78701
3/23	CapMetro Staff	Community Conversation	CapMetro Offices, 700 Lavaca, 78701
3/24	Movability	Community Conversation	Virtual
3/24	Trail Conservancy	Community Conversation	ATP Offices - 203 Colorado St., 78701
3/27	Design Commission	Board, Commission, Committee	Permitting and Development Center, 6310 Wilhelmina Delco, 78752
3/27	Montopolis Neighborhood Association	Community Conversation	Montopolis Recreation & Community Center, 1200 Montopolis, 78741
3/27	East Austin YMCA	Community Event	5315 Ed Bluestein Blvd
3/28	Town Lake YMCA	Community Event	1100 W Cesar Chavez St, 78703
3/28	LBJ Urban Economic Development Class	Community Conversations	LBJ School of Public Affairs, 2315 Red River St., 78712
3/29	ATX Mobility Coalition	Community Conversation	Austin Area Urban League, 8011A Cameron Rd., 78754
3/31	Meeting with Ann Teich	Community Conversation	8716 Research Blvd, 78758
4/1	North Austin YMCA	Community Event	1000 W Rundberg Ln, 78758
4/1	Zilker Park Kite Festival	Community Event	Zilker Park, 78746
4/3	Pedestrian Advisory Council	Board, Commission, Committee	901 South Mopac EXY, 78746



DATE	EVENT	EVENT TYPE	LOCATION
	MLK Neighborhood	Community	3701 E Martin Luther King Jr Blvd.,
4/3	Association	Conversation	78721
	Central Austin		
	Neighborhood		
	Planning Advisory	Community	Lamar Senior Activity Center, 2874
4/3	Committee	Conversation	Shoal Crest Ave, 78705
	Austin Lighthouse -		
	Travis Association for	Community	
4/4	the Blind	Conversation	4512 S Pleasant Valley Rd., 78744
	Baptist Ministers		
	Union/ Austin Area	Community	Mount Zion Fellowship Hall, 2938 E
4/4	Urban League	Conversation	13th St., 78702
		Board,	
	Urban Transportation	Commission,	Austin City Hall, Boards and
4/4	Committee	Committee	Commission, 301 W 2 <sup>nd</sup> St., 78701
4/5	CapMetro ACCESS	Committee	Virtual
	East Riverside/Oltorf	committee	Virtual
	Combined Contact	Community	
4/5	Team	Conversation	Virtual
	i cum	conversation	vii tuui
		Board,	
	Environmental	Commission,	Permitting and Development Center,
4/5	Commission	Committee	6310 Wilhelmina Delco, 78752
		Board,	
		Commission,	Austin City Hall, Boards and
4/6	Mobility Committee	Committee	Commission, 301 W 2 <sup>nd</sup> St., 78701
		Community	
4/6	CapMetro Town Hall	Conversation	Virtual
	ATP Community	Community	
4/6	Update	Conversation	Virtual
		Community	
4/7	Urbanist Happy Hour	Event	1902 E 6 <sup>th</sup> Street, 78702
		Community	
4/10	Central TX Labor	Conversation	Virtual
., 10	LGBTQ Quality of Life	Community	Permitting and Development Center,
4/10	Commission	Conversation	6310 Wilhelmina Delco, 78752
-7/10			



DATE	EVENT	EVENT TYPE	LOCATION
		Board,	
	Construction Advisory	Commission,	One Texas Center, 505 Barton Springs
4/11	Committee	Committee	Rd., 78704
	Texas School for the		
4/11	Deaf	Open House	1102 S Congress Ave, 78704
-		Board,	
	ATP Finance and Risk	Commission,	
4/11	Committee	Committee	Virtual
	ATP Joint Planning,		
	Sustainability, Equity &		
	DBE/Engineering &	Board,	
	Architecture	Commission,	
4/11	Committee	Committee	ATP Offices - 203 Colorado St., 78701
	Real Estate Council of	<b>a</b>	
	Austin - Transportation	Community	
4/11	Committee	Conversation	98 San Jacinto, 78701
4/10	Regional Mobility Summit	Community Conversation	Parmer Events Center, 900 Barton
4/12	Todos Juntos Health		Springs Rd., 78704
4/12	Fair	Community Event	409 W Ben White, 78704
4/12	CapMetro Customer	Board,	405 W Bell White, 78704
	Service Advisory	Commission,	
4/12	Committee	Committee	Virtual
		Board,	
	Community Advisory	Commission,	
4/13	Committee	Committee	ATP Offices - 203 Colorado St., 78701
	Downtown Austin	Community	
4/14	Alliance	Conversation	515 Congress Ave., 78701
		Decid	
	CanMatra Onerationa	Board,	
1/11	CapMetro Operations Committee	Commission, Committee	2010 East Eth Streat 79702
4/14	Blacker the Block,	Committee	2910 East 5th Street, 78702
4/15	Sweeter the Juice Block	Community	
+/ 13		•	1104 F 11th St 78702
<u> </u>			1104 L 1101 30, 70702
4/15	•	•	6002 Jain Lane, Austin, TX 78721
4/15	Party League of United Latin American Citizens	Event Community Conversation	1104 E 11th St, 78702 6002 Jain Lane, Austin, TX 78721



DATE	EVENT	EVENT TYPE	LOCATION
	National Federation of	Community	
4/15	the Blind	Conversation	Virtual
	CAC Hosted		
	Montopolis	Community	Ruiz Branch, Austin Public Library,
4/15	Neighborhood Meeting	Conversation	1600 Grove Blvd., 78741
	Heritage Neighborhood	Community	Lamar Senior Activity Center, 2874
4/17	of Austin	Conversation	Shoal Crest Ave, 78705
	St. Edwards Open	Community	
4/18	House	Event	3001 S Congress Ave
	Building and		
	Strengthening Tenant	Community	
4/18	Action	Conversation	8071 N Lamar Blvd
	Asian American Quality	Community	Austin City Hall, Boards and
4/18	of Life Commission	Conversation	Commission, 301 W 2 <sup>nd</sup> St., 78701
		Board,	
	Bicycle Advisory	Commission,	901 South Mopac EXY (Building 5,
4/18	Committee	Committee	Suite 300)
		Community	
4/19	Austin Outside	Conversation	ATP Offices – 301 Congress, 78704
	Austin Community	Committee	
4/10	College – Highland	Community	C101 Highland Computer 79752
4/19	Campus	Event	6101 Highland Campus, 78752
4/10	South Austin AARP	Community Conversation	South Austin Senior Activity Center,
4/19		Conversation	3911 Menchaca Rd., 78704
	Young Professionals in Transportation –		
	Redline Trail	Community	
4/19	Roundtable	Event	6015 Dillard Cir., 78752
7/13	Austin Community	LVCIIL	
	College – Riverside	Community	
4/20	Campus	Event	1020 Grove Blvd., 78741
., 20	North Austin Civic	Community	
4/20	Association	Conversation	1000 W Rundberg Ln., 78758
-,		Community	
4/20	Farm & City	Conversation	Capital Factory, 701 Brazos St, 78701
	Austin Airport Earth	Community	Austin-Bergstrom International
		Airport, 78719	
		Community	Huston-Tillotson, 900 Chicon St.,
4/22	Earth Day at HT	Event	78702



DATE	EVENT	EVENT TYPE	LOCATION
	Earth Day Festival	Community	Doss Elementary, 7005 Northledge
4/22	(NWACA Event)	Event	Dr., 78731
	Blockwalking Uphill	Community	
4/22	and Yellow Jacket Lane	Event	Uphill and Yellow Jacket Ln, 78741
4/22	District 2 Townhall Event	Community Event	The Union at Easton Park, 7604 Solari Dr., 78744
. (22		Community	
4/23	Creative Action	Event	1023 Springdale Rd., 78721
	American Institute of	Community	
4/24	Architects Roundtable	Conversation	801 W 12 <sup>th</sup> Street, 78701
4/24	Parks and Recreation Board	Board, Commission, Committee	Austin City Hall, Boards and Commission, 301 W 2 <sup>nd</sup> St., 78701
	Zilker Neighborhood	Community	1001 // 10701
4/24	Association	Conversation	1801 Kinney Ave, 78704
4/24	Human Rights Commission	Board, Commission, Committee	Austin City Hall, Boards and Commission, 301 W 2 <sup>nd</sup> St., 78701
	University Area	Community	University Presbyterian Church, 2203
4/25	Partners	Conversation	San Antonio St., 78705
4/25	Housing & Planning Committee	Board, Commission, Committee	Austin City Hall, Boards and Commission, 301 W 2 <sup>nd</sup> St., 78701
4/25	Texas School for the Blind Mobility Team	Community Conversation	1100 W 45th St, 78756
4/25	Austin Young Chamber	Community Conversation	6836 Austin Center Blvd., 78731
4/25	Hispanic/Latino Quality of Life Resource Advisory Committee	Board, Commission, Committee	Austin City Hall, Boards and Commission, 301 W 2 <sup>nd</sup> St., 78701
4/25	Barton Hills Neighborhood Association	Community Conversation	St. Mark's Episcopal Church, 2128 Barton Hills Dr., 78704
4/25	Planning Commission	Board, Commission, Committee	Austin City Hall, Boards and Commission, 301 W 2 <sup>nd</sup> St., 78701



DATE	EVENT	EVENT TYPE	LOCATION
	Yellow Jacket/ Uphill		
	Lane Community	Community	Montopolis Recreation & Community
4/25	Meeting	Conversation	Center, 1200 Montopolis, 78741
	South Congress	Community	Güero's Taco Bar, 1412 S Congress
4/26	Merchants	Event	Ave., 78704
	Greater Austin Asian	Community	
4/26	Chamber of Commerce	Event	8001 Centre Park Dr., 78754
		Board,	
	Joint Inclusion	Commission,	Austin City Hall, Boards and
4/26	Committee	Committee	Commission, 301 W 2 <sup>nd</sup> St., 78701
	Council Memeber Ellis	Community	Hampton Branch Library, 5125
4/26	Community Fair	Event	Convict Hill Rd, 78749
	North Austin		
	Community Event		
	hosted by CAC and	Community	Kick Butt Coffee, 5775 Airport Blvd.,
4/26	Council Member Vela	Conversation	78752
		Community	
4/26	Equity Action Team	Conversation	1000 E 11th St., 78702
	Joint Sustainability	Community	Permitting and Development Center,
4/26	Committee	Conversation	6310 Wilhelmina Delco, 78752
	Austin Neighborhood	Community	
4/26	Council	Conversation	Virtual
	Four Seasons		
	Residences + Four	Community	
4/27	Seasons Hotel	Conversation	98 San Jacinto, 78701
	Waterloo Greenway	Community	
4/27	Conservancy Board	Conversation	1111 Red River St., 78701
- /=-	Austin Community	Community	
4/27	College - Rio Grande	Event	1212 Rio Grande St., 78701
	Urban Land Institute	Community	
4/27	Young Leaders	Conversation	Virtual
	Housing Authority City	<b>.</b>	
4/20	of Austin - Women's	Community	
4/28	Conference	Event	2300 Rosewood Ave., 78702
	Criss Cole	Community	
4/28	Rehabilitation Center	Conversation	4800 N Lamar Blvd., 78756



DATE	EVENT	EVENT TYPE	LOCATION	
	Council Member Kelly	Community		
4/29	Open House	Event	10401 Anderson Mill Rd., 78750	
	C9 Committee Meeting	Community		
5/1	(UT Austin)	Conversation	Virtual	
	District 3 Light Rail			
	Meeting hosted by			
	Council Member	Community		
5/1	Velásquez	Conversation	Virtual	
	African American	Board,		
	Resource Advisory	Commission,	Permitting and Development Center,	
5/2	Commission	Committee	6310 Wilhelmina Delco, 78752	



### BUS STOP AND TRAIN STATION OUTREACH LOCATIONS March 21 – May 2

STOP ID	STOP NAME	ROUTE ID NAME DIRECTION	ZIP
2643	Lavaca/4 <sup>th</sup>	10-South 1st/Red River-Northbound, 483-Night Owl Riverside-Northbound, 7- Duval / Dove Springs-Northbound, 20-Manor Rd/Riverside-Northbound, 486- Night Owl South Congress-Northbound, 30-Barton Creek/Bull Creek- Northbound	78701
2738	Capitol Station (SB)	1-North Lamar/South Congress-Southbound, 982-Pavilion Express- Southbound, 20-Manor Rd/Riverside-Southbound, 30-Barton Creek/Bull Creek-Southbound, 3-Burnet/Manchaca-Southbound, 803-Burnet/S Lamar- Southbound, 985-Leander/Lakeline Direct-Northbound, 990-Manor/Elgin Express-Westbound, 481-Night Owl North Lamar-Southbound, 801-N Lamar S Congress-Southbound, 980-North Mopac Express-Northbound, 105-South 5th Flyer-Southbound	78701
5534	Downtown Station	550-Metro Rail Red Line-Northbound, 550-Metro Rail Red Line-Southbound	78701
2613	Guadalupe/4Th	20-Manor Rd/Riverside-Southbound, 5-Woodrow/East 12th-Westbound, 30- Barton Creek/Bull Creek-Southbound, 483-Night Owl Riverside-Southbound, 7-Duval / Dove Springs-Southbound, 2-Rosewood/Cesar Chavez- Southbound, 10-South 1st/Red River-Southbound, 486-Night Owl South Congress-Southbound	78701
5866	Museum Station (SB)	803-Burnet/S Lamar-Southbound, 801-N Lamar S Congress-Southbound	78701



STOP ID	STOP NAME	ROUTE ID NAME DIRECTION	ZIP
	Austin History Center	1-North Lamar/South Congress-Northbound, 3-Burnet/Manchaca-Northbound,	
2606	Station (NB)	803-Burnet/S Lamar-Northbound, 801-N Lamar S Congress-Northbound	78701
4657	Museum Station (NB)	803-Burnet/S Lamar-Northbound, 801-N Lamar S Congress-Northbound	78701
		1-North Lamar/South Congress-Southbound, 982-Pavilion Express-	
		Southbound, 20-Manor Rd/Riverside-Southbound, 30-Barton Creek/Bull	
		Creek-Southbound, 3-Burnet/Manchaca-Southbound, 990-Manor/Elgin	
		Express-Westbound, 481-Night Owl North Lamar-Southbound, 18-Martin Luther King-Westbound, 980-North Mopac Express-Northbound, 105-South	
501	Guadalupe/16th Street	5th Flyer-Southbound	78701
501	Guudalupe/ 10th Street		/8/01
		481-Night Owl North Lamar-Northbound, 1-North Lamar/South Congress-	
		Northbound, 3-Burnet/Manchaca-Northbound, 803-Burnet/S Lamar-	
		Northbound, 20-Manor Rd/Riverside-Northbound, 801-N Lamar S Congress-	
591	Capitol Station (Nb)	Northbound, 30-Barton Creek/Bull Creek-Northbound	78701
		10-South 1st/Red River-Northbound, 5-Woodrow/East 12th-Eastbound, 7-	
		Duval/Dove Springs-Northbound, 2-Rosewood/Cesar Chavez-Northbound,	
		111-South Mopac Flyer-Northbound, 935-Tech Ridge Express-Northbound,	
		103-Manchaca Flyer-Northbound, 142-Metric Flyer-Northbound, 171-Oak Hill	
6315	805 Trinity/8Th	Flyer-Northbound	78701
		1-North Lamar/South Congress-Southbound, 801-N Lamar S Congress-	
4046	Oltorf Station (SB)	Southbound, 486-Night Owl South Congress-Southbound	78704
		1-North Lamar/South Congress-Northbound, 801-N Lamar S Congress-	
4026	Soco Station (NB)	Northbound, 486-Night Owl South Congress-Northbound	78704



STOP ID	STOP NAME	ROUTE ID NAME DIRECTION	ZIP
2767	Vic Mathias/Auditorium Shores (NB)	483-Night Owl Riverside-Northbound, 1-North Lamar/South Congress- Northbound, 7-Duval / Dove Springs-Northbound, 20-Manor Rd/Riverside- Northbound, 935-Tech Ridge Express-Northbound, 142-Metric Flyer- Northbound, 801-N Lamar S Congress-Northbound, 486-Night Owl South Congress-Northbound	78704
4039	Oltorf Station (NB)	1-North Lamar/South Congress-Northbound, 801-N Lamar S Congress- Northbound, 486-Night Owl South Congress-Northbound	78704
2763	Vic Mathias/Auditorium Shores (SB)	1-North Lamar/South Congress-Southbound, 20-Manor Rd/Riverside- Southbound, 483-Night Owl Riverside-Southbound, 7-Duval / Dove Springs- Southbound, 801-N Lamar S Congress-Southbound, 142-Metric Flyer- Southbound, 935-Tech Ridge Express-Southbound, 486-Night Owl South Congress-Southbound	78704
5869	St. Edwards Station (NB)	1-North Lamar/South Congress-Northbound, 801-N Lamar S Congress- Northbound, 486-Night Owl South Congress-Northbound	78704
5357	31St Street Station (SB)	1-North Lamar/South Congress-Southbound, 30-Barton Creek/Bull Creek- Southbound, 3-Burnet/Manchaca-Southbound, 803-Burnet/S Lamar- Southbound, 481-Night Owl North Lamar-Southbound, 801-N Lamar S Congress-Southbound	78705
5863	UT Dean Keeton Station (SB) UT Dean Keeton Station	1-North Lamar/South Congress-Southbound, 30-Barton Creek/Bull Creek- Southbound, 3-Burnet/Manchaca-Southbound, 803-Burnet/S Lamar- Southbound, 481-Night Owl North Lamar-Southbound, 801-N Lamar S Congress-Southbound	78705
5864	(NB)	803-Burnet/S Lamar-Northbound, 801-N Lamar S Congress-Northbound	78705



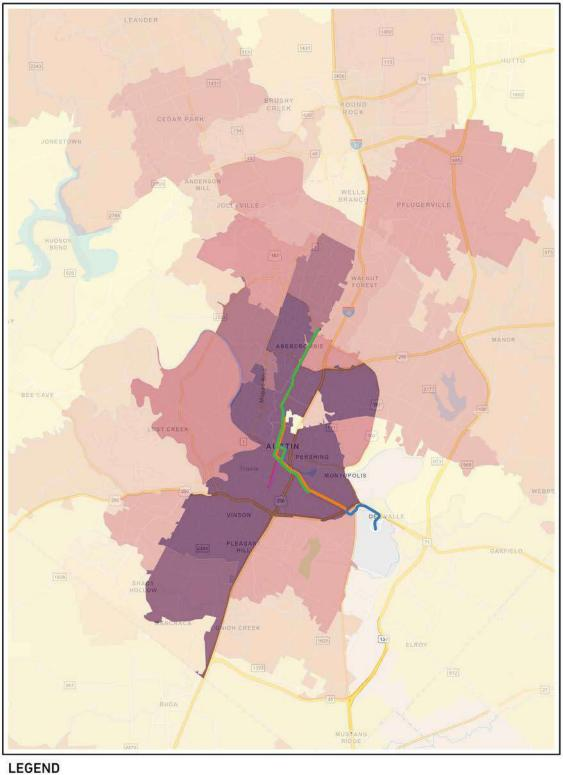
STOP ID	STOP NAME	ROUTE ID NAME DIRECTION	ZIP
		481-Night Owl North Lamar-Northbound, 1-North Lamar/South Congress-	
		Northbound, 3-Burnet/Manchaca-Northbound, 803-Burnet/S Lamar-	
		Northbound, 801-N Lamar S Congress-Northbound, 30-Barton Creek/Bull	
603	31St Street Station (NB)	Creek-Northbound	78705
5865	UT West Mall Station (NB)	803-Burnet/S Lamar-Northbound, 801-N Lamar S Congress-Northbound	78712
1005	Riverside/Pleasant Valley	20-Manor Rd/Riverside-Southbound, 483-Night Owl Riverside-Southbound	78741
3317	Riverside/Yellow Jacket	271-Del Valle-Eastbound, 20-Manor Rd/Riverside-Southbound	78741
4000	Diverside /Terre Creek	483-Night Owl Riverside-Northbound, 7-Duval / Dove Springs-Northbound, 20-	70744
1032	Riverside/Town Creek	Manor Rd/Riverside-Northbound	78741
950	Riverside/Montopolis	20-Manor Rd/Riverside-Northbound, 217-Montopolis Feeder-Southbound, 271-Del Valle-Westbound	78741
		20-Manor Rd/Riverside-Southbound, 483-Night Owl Riverside-Southbound, 7-	
1002	Riverside/Burton	Duval / Dove Springs-Southbound	78741
5728	Riverside/Grove	310-Parker/Wickersham-Westbound, 20-Manor Rd/Riverside-Northbound	78741
1030	Riverside/Willow Creek	20-Manor Rd/Riverside-Northbound, 228-VA Clinic-Westbound	78741
4600	Riverside/Airport		70744
4692	Commerce	20-Manor Rd/Riverside-Northbound, 271-Del Valle-Westbound	78741
		240 Devices (Michaelsen, Michaelsen, d. 250 Almost Divid Coutlebrand, 240	
		310-Parker/Wickersham-Westbound, 350-Airport Blvd-Southbound, 310- Parker/Wickersham-Eastbound, 311-Stassney-Westbound, 311-Stassney-	
6439	ACC Riverside @ Grove	Eastbound, 350-Airport Blvd-Northbound	78741
0100	Pleasant Valley/Riverside		,0,11
6442	WB	20-Manor Rd/Riverside-Northbound	78741
		1-North Lamar/South Congress-Northbound, 801-N Lamar S Congress-	
6355	St. Elmo Station (NB)	Northbound, 486-Night Owl South Congress-Northbound	78745
5551	South Congress Bay I	315-Ben White-Westbound, 315-Ben White-Eastbound	78745



STOP ID	STOP NAME	ROUTE ID NAME DIRECTION	ZIP
	Southpark Meadows		
5873	Station	801-N Lamar S Congress-Southbound, 801-N Lamar S Congress-Northbound	78748
		1-North Lamar/South Congress-Southbound, 990-Manor/Elgin Express-	
484	Triangle Station (SB)	Westbound, 481-Night Owl North Lamar-Southbound, 801-N Lamar S Congress-Southbound	78751
404		1-North Lamar/South Congress-Southbound, 990-Manor/Elgin Express-	78751
		Westbound, 481-Night Owl North Lamar-Southbound, 801-N Lamar S	
5405	Hyde Park Station (SB)	Congress-Southbound	78751
5537	Highland Station	550-Metro Rail Red Line-Northbound, 550-Metro Rail Red Line-Southbound	78752
5304	Tech Didge Day I	201 Nilomar & Congress Southbound 201 Nilomar & Congress Northbound	78753
5304	Tech Ridge Bay I	801-N Lamar S Congress-Southbound, 801-N Lamar S Congress-Northbound	/8/33
	North Loop East Station	1-North Lamar/South Congress-Southbound, 481-Night Owl North Lamar-	
6360	(SB)	Southbound, 801-N Lamar S Congress-Southbound	78756
		1-North Lamar/South Congress-Southbound, 481-Night Owl North Lamar-	
5861	Brentwood Station (SB)	Southbound, 801-N Lamar S Congress-Southbound	78756
		5-Woodrow/EAST 12TH-Eastbound, 803-Burnet/S Lamar-Southbound, 345-	
5877	Sunshine Station (SB)	45th-Eastbound	78756
		1 North Lamar (South Congress Southbound 481 Night Oud North Lamar	
5606	Crestview Station (SB)	1-North Lamar/South Congress-Southbound, 481-Night Owl North Lamar- Southbound, 801-N Lamar S Congress-Southbound	78757
		1-North Lamar/South Congress-Southbound, 481-Night Owl North Lamar-	
467	Fairfield Station (SB)	Southbound, 801-N Lamar S Congress-Southbound	78758
		481-Night Owl North Lamar-Southbound, 801-N Lamar S Congress-	
5859	North Lamar Station	Southbound, 801-N Lamar S Congress-Northbound	78758
		1-North Lamar/South Congress-Southbound, 801-N Lamar S Congress- Southbound	
4540	Rundberg Station (SB)		78758



### Virtual Open House Comments by Zip Code



Simplified LRT Options - NLTC | Pleasant Valley - 38th | Oltorf | Yellow Jacket - Partial Elevated - Airport - Partial Underground

Collected Zip Codes from VOH Count









### MEMORANDUM

TO:	City of Austin Mayor and Council Members, Austin Transit Partnership Board Chair and Board Members, Capital Metropolitan Transportation Authority Board Chair and Board Members	
FROM:	Awais Azhar, Chair, Project Connect Community Advisory Committee	
CC:	Greg Canally, Executive Director, Austin Transit Partnership Dottie Watkins, President and CEO, Capital Metropolitan Transportation Authority Jesús Garza, Interim City Manager, City of Austin Robert Goode, Interim Assistant City Manager, City of Austin	
DATE:	May 11, 2023	
SUBJECT:	Project Connect Community Advisory Committee Austin Light Rail Implementation Recommendations	

As the City of Austin, Austin Transit Partnership, and Capital Metropolitan Transportation Authority move towards implementation of the first phase of the Austin Light Rail component of Project Connect, **the Community Advisory Committee (CAC) recommends one of two light rail implementation options presented to the community and decision makers: On-Street: 38th to Oltorf to Yellow Jacket and On-Street: North Lamar to Pleasant Valley**. The CAC makes this recommendation based on community feedback, conversations with stakeholders and staff, data analysis, and alignment with System-Wide Design Principles that the CAC created in advance of the options being released. Either one of these options would expand transit services for our community and provide certain opportunities, while faced by some challenges, as described below.

### Commitment to Overall Austin Light Rail Vision and On-Street Service

The Project Connect program advances transit connectivity throughout our entire community by expanding MetroRail and MetroRapid Services, creating Austin's first Light Rail system, and improving other transit service and infrastructure. The CAC fully supports the overall Austin Light Rail vision and asks that the leadership of all three parties explore innovative solutions to achieve full implementation of subsequent phases of the vision. The first phase of Austin Light Rail will play a critical role in expanding transit service in Austin. It is also important to plan for future expansions of the system, while

continuing the ongoing work to expand MetroRapid services in our community. It is necessary to ensure the Project Connect program proceeds with a focus on equitably expanding our transit system in a manner that supports the needs of existing riders and provides opportunities to expand ridership.

The CAC recommends the two on-street options for Austin Light Rail because of the greater number of riders served by these options and we believe on-street transit infrastructure will better serve our community at this time by providing seamless connections with other transit modes and active transportation elements, enhancing accessibility to minimize impacts for people with disabilities while also benefiting other users such as those with strollers, and activating the street-level through a better interface between the transit system and the urban sphere.

### **Opportunities and Challenges of Recommended Options**

Both options recommended by the CAC provide certain opportunities, while facing specific challenges. The two recommended options provide the greatest coverage in terms of number of stations and overall system length out of the five options, have higher ridership figures, and provide greater interaction with other mobility modes. The recommended options overall serve a similar number of people and people living in poverty and provide access to a similar number of affordable housing units and low-wage jobs<sup>1</sup>. Furthermore, both of these options provide greater accessibility for people with disabilities and other users such as those utilizing a stroller. However, these options also require significant utility relocations and mitigation of other factors.

From the perspective of equitably expanding transit services, the 38th to Oltorf to Yellow Jacket option serves more Black, Indigenous, and people of color. This option also provides a starter segment on all three legs of the full Austin Light Rail vision plan, allowing for rapid expansion in the future. Furthermore, this option provides better transit services to South Congress (SoCo), giving Austinites alternatives to congested roads and associated parking issues in the SoCo commercial area. At the same time, out of the two recommended options, this option does not serve the most riders or provide access to the most jobs. In addition, while this option allows rail service to be extended to the communities east of Pleasant Valley, locating the maintenance facility in East Austin will necessitate mitigation of any potential impacts and engaging with the neighboring community throughout the design process to address the concerns they have voiced. If, during further planning for this option, the opportunity should arise to build only one of the two proposed flex segments in the first phase of the light rail implementation, the CAC recommends that priority is given to segments that serve the most riders.

The North Lamar to Pleasant Valley option serves the most riders and connects the service to the greatest number of jobs. It provides a critical connection to the North Lamar Transit Center, enhancing connectivity with North Austin and offering opportunities for creating Equitable Transit Oriented Development (ETOD) at that publicly owned site. It also provides a connection with the Red Line MetroRail at the Crestview station. Furthermore, with enhanced design elements, similar to what is recommended below, this option could provide opportunities for seamless future expansion of the light rail system. However, this option includes elements such as construction in the public right-of-way and

<sup>&</sup>lt;sup>1</sup> The data analysis for this section is supported by work completed by Austin Transit Partnership Staff and Dr. Alex Karner, Ex-Officio member of the CAC.

conflicts between the Red Line and light rail that need to be resolved and addressed in the future. In addition, while this option allows rail service to be extended to the communities North of US Highway 183, locating the maintenance facility at the proposed location necessitates further engagement with the neighboring community in the future. Should the North Lamar to Pleasant Valley option be selected, the CAC recommends that tie-in infrastructure, including track switch, be included in the initial phase of development to allow for expandability of the light rail system with minimal disruption to future light rail operations.

Regardless of the option selected for light rail in Austin, it is necessary to address any potential impacts of the maintenance facility on the surrounding communities and to engage with stakeholders in those communities during the design process. Furthermore, the selected light rail option must be aligned with the existing bus and active transportation networks to provide seamless connections for riders. It is also important to ensure that land-use policies, affordable housing opportunities, and anti-displacement efforts support the initial light rail infrastructure to ensure that the greatest number of Austinites can access and benefit from the system equitably.

### Maintenance Facility Recommendations

To ensure that any future maintenance facility created as a part of Austin Light Rail does not have a potential disparate impact on the surrounding community, we ask that the following be considered.

- As design advances, including during parts of the National Environmental Policy Act (NEPA) review process, ensure that there is continued engagement with the community through transparent processes that embody the following principles:
  - Ensure that environmental review documentation is shared with the public in a transparent and timely fashion.
  - Ensure that public engagement efforts are aligned with the Community Engagement and Inclusion Commitments included in the Joint Powers Agreement.
  - Ensure that the environmental review considers impacts from an environmental justice perspective.
  - As appropriate, include the CAC in future design discussions, including the NEPA review process.
- Depending on findings from the NEPA review process, ensure that there is ongoing environmental evaluation and transparency by undertaking the following:
  - If warranted by the Environmental Impact Statement, commit to periodically monitor any potential air quality and noise impacts throughout the lifetime of the project.
  - If monitoring is necessary, ensure data is shared periodically with the Community Advisory Committee in a meeting open to the public.
  - If monitoring is necessary, share data on an easily accessible webpage for the public to review.
- Ensure that the design of the facility supports community needs and is environmentally sustainable using the following approaches:

- Engage with the surrounding community and the Community Advisory Committee in the design of the facility.
- Minimize impacts on any adjacent residential uses, including any site utilized for providing shelter to unhoused neighbors.
- If there is to be any fuel storage, ensure that there is no underground fuel storage.
- Ensure that there is proper on-site stormwater mitigation.
- If possible, allow direct pedestrian access to the facility from the surrounding neighborhood, to allow workers and community members to access the site easily.
- If a sound wall or other solid barrier is built, consider working with the community on a public arts project similar to that for the former Holly Power Plant.
- Utilize green building techniques and advanced environmental standards.
- Preserve or relocate as many heritage trees on the site as possible.
- Ensure that there is proper noise and light mitigation, where necessary, using the following approaches:
  - Utilize a landscape buffer and setbacks from residential uses.
  - Where necessary, create a sound wall or other solid barrier.
  - Utilize shielded and directional light fixtures.
  - If necessary, provide adjoining residential property owners the opportunity to soundproof openings in the direction of the facility, this includes both owner and renter-occupied properties.
  - Ensure that there is minimized idling of non-light rail vehicles on the site.
- Provide the surrounding community with benefits that serve their needs, including, but not limited to, the following:
  - Explore the potential for education and workforce partnerships with local school districts and community college to create work opportunities for local residents during the construction and operation phases.
  - Within the constraints of federal guidelines, create internal and external spaces that are accessible to the community for hosting meetings, holding community gatherings, and other activities.
  - Explore the ability to provide walking paths on the periphery of the facility.
  - Proactively work to ensure the participation of Disadvantaged Business Enterprises in the project, with an aim to support business of all types.
  - Explore opportunities to incorporate public art programs, such as those at the former Holly Power Plant site.
  - Ensure that all community spaces provided on the site, or surrounding it, are accessible for people with disabilities and other users.

Austin Light Rail will increase connectivity and accessibility in our community by providing an enhanced transit experience. The CAC sees great opportunities for the Austin community with both the 38th to Oltorf to Yellow Jacket and North Lamar to Pleasant Valley options. The CAC wishes to thank the Austin Transit Partnership for their commendable community engagement efforts, supporting the CAC through

this decision-making process, and providing us with all necessary information to make these recommendations.

If you should have any questions, I can be reached at bc-awais.azhar@austintexas.gov.

Date of Approval: May 11, 2023

Record of the vote: Approved on a 11-0-0 vote (Committee Member Elias absent; one vacancy)

Attest: Vi, Project Connect Community Advisory Committee Chair

# waterloo greenway

#### 2023 Board of Directors

lesús Aquirre

May 2, 2023

Austin Transit Partnership Re: Project Connect — Waterloo Greenway Conservancy Public Comment

Dear Austin Transit Partnership,

Since 2019, Waterloo Greenway Conservancy has supported Project Connect's vision for a more connected Austin community and participated in the Transit Forward coalition. Waterloo Greenway Conservancy believes it is important to improve transit access to downtown Austin for both quality of life benefits and supporting equitable development. Providing the community with safe, reliable, and affordable transit options will also connect hundreds of thousands of Austinites with the community-centered programs and amenities at Waterloo Greenway. The second phase of Waterloo Greenway will break ground this May, creating new bike and pedestrian trails, with parkland amenities and a restored landscape that would enhance access to Project Connect's lake crossing.

After reviewing the recent update to the Project Connect Phase 1 plan, we would like to share the following feedback and recommendations based on the information we have available today:

1. Prioritize access to the Eastern Side of Downtown: The Trinity St. crossing is critical to providing more direct, accessible transit to the eastern side of downtown and Waterloo Greenway. This option brings a station within close walking distance of the Greenway, the ESB-MACC, Palm School, and the Rainey Street Historic District, connecting more of our community with the public amenities in and around Waterloo Greenway. Enhanced access to eastern downtown would also support the vision for a well-connected and accessible Palm District that seeks to encourage walking, biking, public transit use, and leverage the significant investments around Project Connect transit lines to foster pedestrian friendly places. We encourage planning additional transit segments to enhance access from the Convention Center, continuing northward to better connect to the Palm and Innovation Districts.

Hayden Brooks Jamie Chandlee Michelle Cline Virginia Cumberbatch Cotter Cunningham Kira Dell **Bianca** Garcia Miguel Garza Mary Hager **Caroline Haley** Alyssa James Julie Jumonville Ali Khataw Tim LaFrey Lauren Moorman Katie Naranjo Xavier Peña **Elizabeth Rogers** Anne Smalling Martha Smiley lim Susman Marissa Tarleton John Teinert **Roosevelt Weeks** 

1111 Red River St. Austin, TX 78701 (512) 541-3520 waterloogreenway.org



# waterloo greenway

- 2. **Prioritize construction of a new bridge at Trinity St.:** A bridge at Trinity St. provides a pedestrian and bicycle connection across Lady Bird Lake at the southern terminus of the Waterloo Greenway. This will open up access to South Austin and the development of the South-Central Waterfront. It will also provide a safe pedestrian and bicycle connection on the eastern side of the lake, aligning with one of the important goals in the Waterloo Greenway Design Plan.
- 3. **Support a transit-oriented vision for the growth of the eastern side of downtown**: The area around Waterloo Greenway represents the largest remaining opportunity for growth in downtown Austin. With approximately ten private development projects either planned or under construction in the Rainey Street Historic District, Project Connect has an opportunity to shape more transit-oriented development patterns and reduce reliance on single-occupancy vehicles, as this area continues to grow and develop.
- 4. **Connect as many community members as possible to Waterloo Greenway:** Project Connect provides an opportunity to connect our community to Waterloo Greenway like never before, leveraging the significant public and community investment in our 35-acre park system. Light rail access on the eastern side of downtown will allow more people to visit downtown safely and affordably, augmented by potential caps extending connectivity to East Austin across IH-35. We believe it is important that Phase 1 serves as many potential riders as possible.
- 5. **Prioritize pedestrian-oriented design:** Prioritize the experience of pedestrians over vehicles when redesigning the streets to accommodate light rail. Waterloo Greenway is part of reshaping our downtown as a pedestrian and bike friendly place for all ages and abilities. The design of the downtown rail system should support and enhance these goals, as articulated in the Waller Creek District Design Guidelines and reinforced by the Waterloo Greenway Design Plan.
- 6. **Minimize impacts to parks and open space**: While envisioning the future of Austin transit's system, existing parks and open spaces should be protected to the fullest extent possible, including native habitats and our beloved tree canopy.

We encourage Austin Transit Partnership to consider the significant opportunity to better serve eastern downtown through a Trinity alignment crossing and opportunity to build upon Waterloo Greenway's investment towards a 1.5-mile connected park system.

Sincerely,

Jesús Aguirre Waterloo Greenway Conservancy, CEO

Waterloo Greenway Conservancy 1111 Red River St. Austin, TX 78701 (512) 541-3520 waterloogreenway.org





May 1, 2023

Members of the Austin Transit Partnership:

On behalf of the members of AIA Austin, thank you for your tireless efforts in promoting and expanding transit options across our community. As architects, we understand that a robust and efficient transit system provides a more equitable and sustainable urban fabric. And as you proceed through your public engagement period, we hope this letter can provide a brief outline of this organization's priorities, for your consideration at every crucial decision point along the way.

- Encourage Affordability: We understand that the current options for light rail are somewhat scaled back from the original blue/orange lines, mainly due to price escalation and the demands of initial investment in maintenance facilities, etc. As Project Connect hears public opinion on the five options and their sub-options, we encourage you to keep equity and inclusivity as a core value. The establishment of a light rail system is inherently inclusive. Beyond that, we ask that you give overwhelming preference to Austin's communities that are historically disenfranchised, to ensure that these families can retain their crucial places within our growing city.
- **Data-Driven Decisions:** The five light rail options each present a different set of priorities. When considering the best path forward, we encourage you to give considerable weight to the data points that indicate the most effective route. These points include maximizing ridership, distance, and transfer opportunities, while also considering the delicate balance between speed and access/reach of stops.
- Quality of the Street Experience: The benefits of promoting a positive street life are very well known. Improved transit can be a tool to deemphasize our reliance on automobiles, and reestablish priority to people, businesses, places, and parks. AIA Austin encourages Project Connect to consider some of the challenges that elevated lines might create within a thriving urban fabric that puts people at its center.
- Alignment with Precedents: Austin has several previously established urban studies that could prove beneficial to Project Connect's efforts. These include: Design Commission's 2009 Urban Design Guidelines for Austin, which focuses on creating quality public space downtown; The Great Streets Plan, established in 2001 to provide equitable roadway/sidewalk zones and enhanced streetscapes; the Austin Strategic Mobility Plan (ASMP) that prioritizes equity, accessibility, and affordability; the Downtown Austin Plan, which establishes Downtown Austin as a destination, meant to be experienced and not passed through; and the Imagine Austin Comprehensive Plan, adopted in 2012 as a designed embodiment of the city's high standards of maintaining sustainable, diverse, and equitable opportunities. We hope that you continue to refer to these guidelines at crucial decision-making points along the way.

Like you, the members of AIA Austin are committed to helping the city make sound, safe, and informed decisions for the betterment of the people of our city. We look forward to being a resource to you as you move this transit plan forward.

Christy Taylor, AIA AIA Austin President, 2023

AIA Austin 801 West 12<sup>th</sup> Street Austin, TX 78701 т(512) 452 4332

aiaaustin.org

Greg Canally Executive Director Austin Transit Partnership

May 2, 2023

Mr. Canally,

On behalf of the membership of AURA, Austin's largest grassroots, pro-transit organization, we wanted to share our feedback regarding the current ATP Project Connect options.

First, we want to express our appreciation for ATP staff and engineers for their availability and helpfulness during the public input process. Throughout our discussion process, ATP provided detailed information and answered numerous questions. This was crucial for the success of the AURA Project Connect Working Group and allowed us to conduct a comprehensive and holistic evaluation of each Project Connect option. We appreciate their support and engagement.

To analyze all light rail options and the future of transit in Austin, the all-volunteer AURA Project Connect Working Group built a robust evaluation framework. Our goal was to equip Austinites with the necessary information to understand and contextualize each option's impact on the city. Additionally, we aimed to provide a formal recommendation to inform an official endorsement vote of the AURA membership. After extensive research and investigation, the AURA Project Connect Working Group confidently settled on a specific recommendation: On-Street 38th to Oltorf to Yellow Jacket with the South 1st river crossing.

While all options are undoubtedly better than the current lack of any light rail, the working group has recommended the 38th to Oltorf to Yellow Jacket option because it lays the best foundation for the city overall. It balances every key criterion while providing a foundation that enables us to quickly and iteratively expand the system, achieve our mode shift goals, and connect every part of Austin. Although the lack of grade separation and connections to valuable destinations such as the airport are valid concerns, the working group believes that these issues can be mitigated or resolved while retaining the strengths of this initial build option. You can see the full output of the working group (recommendation, evaluation matrix, and reports) at

https://aura-atx.org/project-connect-working-group-recommends-on-street-38th-to-oltorf-to-yello w-jacket-light-rail-option/

The AURA membership also chose to endorse the On-Street 38th to Oltorf to Yellow Jacket rail option, but to also support all of the rail options. This choice shows continued, strong support for Project Connect, and that any of the light rail plans would be vastly preferred to Austin's current lack of light rail. It's worth noting that the vote was narrowly won, the On-Street North Lamar to Pleasant Valley option was a very close runner-up. We believe this shows the membership greatly values high ridership and believes that the significant compromises necessary for full grade separation through downtown are not worth it. In making this decision, we recognize that without grade separation our shared responsibility as transit planners and advocates will be

even greater to ensure that private vehicles are given as few opportunities as possible to interfere with our more efficient and higher capacity transit options. AURA members also voted with a strong preference for the South 1st crossing and that the Austin Airport connections should not be a high priority for Project Connect's initial phase.

Thank you for carefully considering our input and we are excited to collaborate with Austin Transit Partnership, Austin City Council, and CapMetro to make Project Connect an historic success.

Sincerely, AURA Board, on behalf of the AURA members

Cc: Members of the Austin Transit Partnership Board



CONGRESS FOR THE NEW URBANISM CENTRAL TEXAS CHAPTER

CHAPTER OFFICE P.O. Box 685261 Austin, TX 78768 info@centraltexascnu.org www.centraltexascnu.org

BOARD OF DIRECTORS Heyden Walker President Anaiah Johnson Vice-President Jordan Feldman Treasurer Adam Greenfield Secretary

Greg Kiloh Dean J. Almy III Dave Sullivan Veronica Castro de Barrera Sean Thompson Candace Craig Logan Saldivar Blok Brandon Hammann Kevin Howard Christine Freundl Priya Patel Jacob Howard Sinclair Black *Director Emeritus* 

Mike Krusee Director Emeritus

Austan Librach Director Emeritus

NATIONAL OFFICE 1720 N Street Washington, DC 60603 Tel: 312-551-7300 Fax: 312-346-3323 cnuinfo@cnu.org www.cnu.org May 2, 2023

Greg Canally Executive Director Austin Transit Partnership 203 Colorado Street Austin, Texas 78701

Re: Austin Transit Partnership Light Rail Open House

Dear Mr. Canally,

On behalf of the Board of Directors of CNU-CTX, I wish to thank the staff at Austin Transit Partnership for presenting the revised plans for the initial phase of Austin's Light Rail investment. We understand that all plans have to be equally grounded in fiscal reality and aspirational ambition to actually transform our city and we appreciate the straightforward way in which the options have been presented to the community. Please note that CNU-CTX Board Member Veronica Castro de Barrera who serves on the ATP Board as Chair has recused herself from the discussion and vote on this topic.

There are two large impending infrastructure projects that will largely determine the shape Austin takes for many decades: Project Connect and I-35. Project Connect, if done well, will be a massive step forward towards realizing the promise of our City's Imagine Austin Comprehensive Plan to grow as a compact and connected city, whereas the I-35 expansion will be a massive step backwards. If ATP makes the right decisions over the coming decades, we'll come to understand the wisdom of this generation of Austinites' choice to build a robust transit backbone and the folly of TxDOT's pursuit of illusory "congestion relief" will be laid bare.

We think the following principles will give the initial phase of Project Connect the best chance of success:

**Route:** The initial route should maximize ridership potential connecting the major employment centers and destinations to the greatest number of potential riders. This primary need for ridership should also be balanced against certain equitable considerations in creating a system that reaches a broad sector of the community and that builds confidence in the voting populace that this investment is for all of Austin and all of Austinites. The data indicate that the North Lamar to Pleasant Valley route will maximize the potential for ridership on this initial phase and provide a strong backbone upon which we can build out a full-fledged transit system. We also think there are many attractive qualities about the 38th to Oltorf to Yellow Jacket route (in which case we think an extension to 45th is the preferable option). We think starting with a solid first phase with one of these two options will provide the community with the best chance at seeing the fulfillment of the ultimate complete vision of Project Connect. We hope that subsequent phases to expand the system and serve more parts of the city will be rapidly planned and built so that there is minimal delay in achieving a complete system. **Grade Separation:** While there might be certain tradeoffs between operational efficiencies and convenience, we believe that surface running light rail has the potential to offer the best user experience if designed appropriately. We feel that the options that have the transit that runs in dedicated transit pathways on the surface to be the preferred option and that while grade separation avoids for conflicts with automobiles and existing infrastructure, it makes sense to run the system primarily at street level (in dedicated ROW) where it can be accessed comfortably and conveniently by pedestrians. However, for surface running transit to be truly successful the design of the public realm and the streets surrounding stations must prioritize pedestrians and micro mobility and deprioritize private automobiles.

**The Public Realm and Street Design**: We feel that running transit on the streets is only a benefit if we also take the opportunity to truly remake those streets to be safe, comfortable, pleasant, and interesting for pedestrians. Streets comprise the largest fraction of Austin's public realm and we should do a better job of making them places for people. Every transit trip begins and ends with someone using an active transportation option (walk, bike, scooter, etc.). We must design the streets and places that we run transit to prioritize their needs. From the renderings presented, there is work to be done here and we encourage Capital Metro, ATP, and the City of Austin to work together to shift the allocation of space and design of these roadway away from prioritizing automobiles and towards the people who will ultimately be using the transit system.

To that end, we continue to support a car-free Drag and we also support looking at additional route segments for car-free streets. While there won't be one right design for all places, generally the following should be observed throughout the routes:

- Sidewalks along the route and on cross streets leading to stations should be wide and generous to accommodate increased pedestrian traffic.
- Street trees (located between the sidewalk and the roadbed) should be considered an essential element of street design on the routes and cross streets to the stations. There are many benefits to street trees including providing shade, evaporative cooling, improved street safety for all modes and softening the noise and hard edges of a busy city. Street trees can greatly enhance the safety, comfort, and utility of transit options.
- Slip lanes should be eliminated surrounding transit stations and on other intersections along likely pedestrian and micro mobility routes to the station.
- Where feasible we should have dedicated lanes for active micro-mobility transportation users.
- Streets should prioritize moving pedestrians first, micro mobility second, transit third, and cars last. Transit streets, especially downtown, should be designed to discourage through traffic for automobiles while providing necessary access for deliveries to businesses and to existing driveways and emergency access along the route.
- Just as our transit system operates as a network, our active transportation system should operate as a complete and connected network, with safe crossings, continuous sidewalks, and continuous micro mobility lanes. Our transit and active transportation networks should always work together to provide comfortable, connected, safe, and seamless trips.
- We should remake streets as complex places and consider the multiple user types and ways in which people use the public realm introduce elements that make the street an enjoyable destination itself, a place to linger, and not just travel through. Elements might include sidewalk cafes, public art, street furniture, water fountains, places for buskers, kiosks or other places for vendors or food carts.

Land Use: While this is not something that ATP can do on its own, we want to stress that transportation and land use are not separate issues. We build transportation to serve land use and the land use we choose to build will determine the success of that transportation. We are making a multi-billion-dollar investment of taxpayer money in transit, and we owe it to the taxpayers to

give that investment every chance of success. To that end, we should look at all land in close proximity to stations as an opportunity to increase the intensity and bring as wide as possible diversity of housing options so that as wide as possible diversity of people can be best served with this investment into our transit network. Moreover, in the immediate station areas, we should encourage land uses that provide conveniences and serve the daily needs of transit riders. Creating station area plans along the entire network of high frequency transit options will put us in the best position to de-emphasize travel by automobile and reduce VMT over the course of the next century. Finally, if we are going to prioritize housing in and near our transit corridors (as we should), then it is also an imperative upon the city to make these corridors quality places for people to live their lives.

If we do this correctly, we'll lay down the foundation for being the kind of city that matches our aspirations. We appreciate your consideration of these important items.

Very respectfully yours,

Mitos Latot

Mateo Barnstone, Director CNU-CTX

CC:

Peter.Mullan@atptx.org lonny.stern@atptx.org input@atptx.org

Kirk Watson <u>kirk.watson@austintexas.gov</u> Paige Ellis <u>paige.ellis@austintexas.gov</u> Zohaib Qadri <u>zo.qadri@austintexas.gov</u> Natasha Harper-Madison <u>natasha.madison@austintexas.gov</u> Vanessa Fuentes <u>vanessa.fuentes@austintexas.gov</u> Jose Velasquez jose.velasquez@austintexas.gov Chito Vela <u>chito.vela@austintexas.gov</u> Ryan Alter <u>ryan.alter@austintexas.gov</u> Mackenzie Kelly <u>mackenzie.kelly@austintexas.gov</u> Leslie Pool <u>leslie.pool@austintexas.gov</u> Alison Alter <u>alison.alter@austintexas.gov</u>

#### atpboardinfo@atptx.org

BoardOfDirectors@CapMetro.org

### BOARD/COMMISSION RECOMMENDATION: 20230502-005

Urban Transportation Commission

### Recommendation Number 20230502-005: Project Connect Light Rail Implementation

WHEREAS that the UTC affirms that surface-running light rail is a good option to address the cost estimates for the Project Connect light rail plan, that can be built in a manner that ensures reliability, and that surface-running light rail has many advantages including access for users of all abilities; and

WHEREAS in every city in the United States with light rail has more bus boardings than rail boardings; and

WHEREAS even after the completion of the light rail lines bus ridership in Austin is likely to exceed rail ridership; and

WHEREAS rapid transfers between bus and light rail will be needed to maximize light rail ridership; and

WHEREAS the UTC believes that high ridership on the first segment to be completed will have a significant impact on public support for further system expansion; and WHEREAS, most residents of Austin fly infrequently, extending the route to the airport limits the first phase's reach into high ridership communities, and the airport is already served by the high-frequency bus route 20; and

WHEREAS Project Connect planning processes in 2019 identified the area around Rutland and Lamar as having high ridership potential for the Orange Line; and WHEREAS that area has a high proportion of people of color; and

THEREFORE, BE IT RESOLVED that the UTC recommends the North Lamar Transit Center to Pleasant Valley option because is it has significantly higher forecast ridership than the other options, connects well with existing bus routes and the Red Line, has the lowest cost per forecast rider, and because following phases could easily extend service from North Lamar Transit Center to higher-ridership areas with great equity impact; and

BE IT FURTHER RESOLVED that the UTC also recommends the 38th to Oltorf to Yellow Jacket option, as it is the second highest forecasted ridership option, has high frequency on the main

spine, builds a desired leg to South Congress, and to a greater extent, avoids right-of-way not controlled by the City of Austin; and

BE IT FURTHER RESOLVED that the UTC also recommends that Austin Transit Partnership (ATP) seek any cost-saving or external funding measures that might enable the best parts of the two recommended plans to influence one another, for example, if the North Lamar to Pleasant Valley option is chosen building the "Y" segment for a leg to South Congress, or for the 38th to to Oltorf to Yellow Jacket option is chosen, extending the line on North Lamar, as far past 38th Street as possible, ideally to Crestview Station; and

BE IT FURTHER RESOLVED that the UTC requests that ATP releases the forecast number of bus transfers at each proposed light rail station and that as the design for the stations evolves, ATP provide information about how fast bus/train transfers are forecast to be; and

BE IT RESOLVED that the UTC requests Austin City Council direct Austin Transportation and Public Works Department to create a Project Connect Ordinance 2.0 that will crystallize the streetlevel changes needed to support a surface running rail system in downtown Austin, and bring this ordinance to City Council within 6 months of the selection of the preferred light rail implementation option. Items to be covered in this ordinance could include, but are not limited to: parking garage entries and exits and curb cuts, street and intersection closures, street space reallocation on both Guadalupe and Lavaca, street directionality changes, signal timing, and pedestrianization of streets.

BE IT FURTHER RESOLVED, that the UTC requests ATP and CapMetro evaluate options to enhance MetroRapid service on corridors that are potential future light rail expansion routes. These evaluations should include whether "rail ready" Bus Rapid Transit with Dedicated Median Bus Lanes and light rail style platforms can be developed along these corridors to provide a high level of service and quickly transition these areas to light rail when funding is available; and

BE IT FURTHER RESOLVED, that the UTC also recommends that ATP engage the City of Austin, relevant stakeholders, and the public following the selection of a preferred light rail implementation option, in a scoping project for multimodal investments to ensure light rail integrates with and expands Austin's existing and future pedestrian, bicycle, and transit connections. In keeping with the Contract with the Voters, ATP should prioritize ROW for pedestrians, cyclists, micro-mobility users, and other transit options over preserving access for private auto traffic; and

BE IT FURTHER RESOLVED, that the UTC also recommends that if any part of the preferred light rail implementation option will require ROW acquisition from TxDOT, ATP should designate and publish an alternative plan in the event that ROW is not granted by TxDOT; and

Date of Approval: May 2, 2023

Record of the vote: 7-0 vote with Commissioner Wayne absent

Attest: Christopher Parks, Staff Liaison



### League of United Latin American Citizens District VII Austin, Texas

May 2, 2023

Mr. Greg Canally Executive Director Project Connect Austin, Texas

Dear Mr. Canally,

LULAC District VII is providing you and the Board of Directors with our feedback to your recent scenarios for the startup of LRT.

1. Light Rail Scenarios. LULAC understands the trade-offs of the various scenario trade-offs with the goal of staying within a system that is now significantly over budget. Part of LULAC's support for the November 2020 Proposition A election was that equity would be a large part of the plan elements. In particular LULAC's interest was that the Green Line could be implemented in a timely fashion along with key expansions of Metrorapid and Metroexpress including neighborhood circulators. The other aspect our support was that \$300 million was programmed for anti-displacement.

The five plans presented for the Project Connect's first phase does not include the Green Line. The Green Line operating on a freight line extending east would provide critical connectivity to other corridors with options to travel to jobs, education, and social, housing, health, and other services within Austin and the surrounding areas. LULAC recently completed a demographic study, and the findings show that most of the working and poverty populations are located northeast and east outside of central Austin.

LULAC aligns with several of the recent comments made at the City Council Housing and Planning Committee discussing the light rail designs. Natasha Harper-Madison raised the issue of lack of northeast and east rail lines, *"We have 365,000 workers in our hospitality industry in this city. Where do the people working at the Hilton, and at the W, where do they live? You don't wanna know. They out here riding with no inspection because they have to…they just spent their whole income tax return on a car because they had to. All of these things have a direct impact on people's lives."* 

# Given that the Green Line will be substantially delayed LULAC recommends that Project Connect take a hard look at fast-tracking and implementing the Green Line as soon as possible.

2. Workforce Development. LULAC appreciates that Project Connect has contributed \$300,000 in planning funds to the development and implementation of a workforce plan. LULAC is calling on Project Connect to allocate substantial funds to ensure that the workplan is implemented. Project Connect should provide resources and support to recruit, retain, and train transit works to ensure that the Austin transit industry has the workforce needed for today and the future. Elements of the support should include:



## League of United Latin American Citizens District VII Austin, Texas

- Cooperative agreements with various agencies to develop innovative workforce projects
- Reports and information on the results of those projects
- A new transit workforce technical assistance program

The partnership with the Workforce Solutions Capital Area (WFS) is a good start. LULAC has had concerns about WFS's impact. Reviewing their impact reports, WFS has significantly lagged behind in meeting goals in helping residents secure middle-skill jobs and move out of poverty. It is obvious that Project Connect go beyond just a partnership with WFS and consider other innovative approaches including:

- Developing apprenticeships, on the job training, and instructional training for public transportation maintenance and operations occupations
- Building local, regional, and statewide public transportation training partnerships with local operators, labor union organizations, workforce development boards, and other agencies to identify and address workforce skill gaps
- Improving safety, security, and emergency preparedness in local public transportation systems through improved safety culture and workforce communication with first responders and the riding public
- Addressing current or projected workforce shortages by developing partnerships with high schools, community college, and other community organizations

# LULAC recommends that Project Connect allocated a sufficient and significant budget (millions) for workforce development.

**3. Project Connect's \$300 million for anti-displacement.** LULAC is still evaluating the amounts allocated for anti-displacement including the \$20 million going to nonprofits including the anti-displacement strategies especially in the context of the Federal Transit Administration's Title VI Disparate Impact and Disproportionate Burden Policy.

The published anti-displacement investment timeline shows \$100 million for years 1-3; \$100 million for years 4-8; and \$100 million for years 9-13. The funding is being allocated for land acquisition, preservation and rehabilitation; affordable housing development; programs; and other strategies addressing immediate needs; and staffing, community engagement and marketing.

Since Project Connect's budget has grown from \$7.1 billion to over \$11.6 billion. A portion of the anti-displacement budget is for land acquisition and affordable housing which is also subject to the same inflationary influence that has affected the Project Connect budget. A \$300 million will not suffice with the increases in costs that the Project Connect has experienced.

# LULAC strongly recommend that the Project Connect budget for anti-displacement double it to an investment to at least \$600 million.

4. **Project Connect financing**. LULAC supports Mayor Watson's strategy to work with the Texas House and Senate to obtain voter approval for any debt issuances that incorporate considerations that align



## League of United Latin American Citizens District VII Austin, Texas

with the City of Austin debt issuance features. The voters will appreciate the transparency and accountability to approve any debt issuances. LULAC has always had a concern that allowed Project Connect to issue unauthorize debt through certificates of obligation.

An election should be held as soon as possible to allow the Federal Transit Administration and secure federal funding as soon as possible. LULAC will looking for an increased budget for anti-displacement and fast-track of the Green Line.

Project Connect should take notice that the City of Austin has "an enormous of unissued debt - \$1.8 billon," in the word of Interim City Manager Jesus Garza. Recently the City has advised that it not advisable to have another bond election until 2026.

LULAC recommends that Project Connect take the opportunity to include additional funding for affordable housing, workforce development, and fast-tracking the Green Line in a November election.

LULAC also has comments on Project Equitable Transit Orientation that it will present in a detailed report at a later date.

Thank you for the opportunity to provide our comments.

Sincerely,

Cynthia Valadez

Cynthia Valadez LULAC District VII Director



BOARD OF DIRECTORS

Andy Austin RETIRED UNITED STATES MAGISTRATE JUDGE CHAIR

Mike Shaw R BANK TREASURER

Tara Shaikh TARA SHAIKH LAW SECRETARY

Claire Hempel DESIGN WORKSHOP CHAIR ELECT

Zach Hunter ARTIS PAST CHAIR

Leah Bojo DRENNER GROUP

Cara Caulkins CARA CAULKINS COMMUNICATIONS

Ryan Coaxum GUARANTY BANK & TRUST

Alejandro Delgado TEXAS EDUCATION AGENCY

Lisa Fritsch DELL TECHNOLOGIES

Sandra Gonzalez HID GLOBAL

Matt Harriss BUTLER FAMILY INTERESTS

Ashley Jones

Kevin Lanza UTHEALTH SCHOOL OF PUBLIC HEALTH

Mike Marin BOULETTE GOLDEN & MARIN LLP

Jim Matoushek

Muna Mitchell FREESE AND NICHOLS

Chris Ragland RAGLAND HOLDINGS LLC

Brad Stein

Scott Thomas CIRRUS LOGIC, INC

Chris Whitaker HORIZON BANK Austin Transit Partnership Re: Project Connect and The Ann and Roy Butler Hike and Bike Trail at Lady Bird Lake

Dear Austin Transit Partnership:

On behalf of The Trail Conservancy, we are writing to provide our feedback on the five options presented during the recent public engagement process for Project Connect.

The Trail Conservancy (TTC) serves as the formal partner to the City of Austin for all of Town Lake Metropolitan Park and the Ann and Roy Butler Hike and Bike Trail (collectively "The Trail"). We manage day-to-day operations on the almost 300 acres of space that make up the Trail, as well as oversee capital improvements and programming on the Trail. Because the Trail receives over 5 million visits annually it is vital that ATP take into account impacts to the Trail when it decides among the options it is currently considering.

A few preliminary remarks:

• TTC has limited its feedback solely to impacts on the Trail. It does not take any position on the many other issues presented by the five options (where the routes should be, whether rail should be underground, whether it serves the airport, etc.).

• Collectively, the five options present only two locations at which the rail line will cross Lady Bird Lake, and thus the Trail. Given this, our focus here is on the lake crossing options, and primarily upon their location.

• There was not a lot of detail provided about the options to cross Lady Bird Lake. In our meeting we were shown some slides that addressed the crossings. We asked for copies of those slides so we could study them in more detail, but to date we have not received them. Thus, our comments are based on the limited information we have, and our feedback could change if we knew more.

• In forming our feedback we've obtained the input of our staff, as well as the full board of TTC. We also called upon all that we've learned in our 20 years of engaging the community to find out what it does, and does not, want to see on the Trail. Finally, we've looked at the options through the lens of our mission: "to protect, enhance, and connect the Ann and Roy Butler Hike-and-Bike Trail for the benefit of all." In our analysis, we landed on three primary criteria to evaluate the options:

- Which crossing provides the greatest access to the Trail;
  - What impact will the crossings have on the Trail environment; and
- What impact will the crossings have on Trail users.

April 21, 2023



BOARD OF DIRECTORS

Andy Austin RETIRED UNITED STATES MAGISTRATE JUDGE CHAIR

Mike Shaw R BANK TREASURER

Tara Shaikh TARA SHAIKH LAW SECRETARY

Claire Hempel DESIGN WORKSHOP CHAIR ELECT

Zach Hunter ARTIS PAST CHAIR

Leah Bojo DRENNER GROUP

Cara Caulkins CARA CAULKINS COMMUNICATIONS

Ryan Coaxum GUARANTY BANK & TRUST

Alejandro Delgado TEXAS EDUCATION AGENCY

Lisa Fritsch DELL TECHNOLOGIES

Sandra Gonzalez HID GLOBAL

Matt Harriss BUTLER FAMILY INTERESTS

Ashley Jones AQUILA COMMERCIAL

Kevin Lanza UTHEALTH SCHOOL OF PUBLIC HEALTH

Mike Marin BOULETTE GOLDEN & MARIN LLP

Jim Matoushek

Muna Mitchell FREESE AND NICHOLS

Chris Ragland RAGLAND HOLDINGS LLC

Brad Stein

Scott Thomas CIRRUS LOGIC, INC

Chris Whitaker HORIZON BANK Having said all of this, and applying these criteria, we believe that the Trinity Street crossing is preferable. This is how we got there.

Access to the Trail: One of our primary missions is to make the Trail accessible to all of Austin. As Austin has grown, it has gotten more and more difficult for those who do not live adjacent to the Trail to get there. A light rail system has the potential to remedy that.

We believe that the Trinity crossing will offer the most access to the Trail for several reasons. First, it includes stations close to the Trail on both sides of Lady Bird Lake. Moreover, a pedestrian bridge at the Trinity location provides a new, additional lake crossing, opening up the north and south sides of the Trail to areas not currently served by a bridge. On the other hand, there are already several options for pedestrians to cross the lake in the immediate vicinity of a South 1st crossing.

Further, our mission also includes connecting the Trail with other parts of Austin. Waterloo Greenway is about to break ground on its Phase II project from the confluence of Waller Creek and Lady Bird Lake to Fourth Street, connecting the Waller Creek Trail with the Butler Trail. The Trinity crossing provides a rail station adjacent to this junction, providing many more people access to these soon-to-be connected trails.

**The Environment:** We also believe that the Trinity crossing minimizes the environmental consequences that could flow from a rail line crossing the Trail. For instance, the stations and rail lines associated with the Trinity crossing appear to have a smaller Park footprint than the South 1st stations and lines do, particularly in the Auditorium Shores area. In addition, there is already a dark "dead zone" under the Drake (South 1st) Bridge on the north side of the lake. Adding yet another bridge immediately next to the Drake Bridge will only enlarge this "dead zone." Finally, the preservation of heritage trees is also of great importance, and it appears that the Trinity crossing would have the least impact on heritage trees of the two options.

**User Experience:** TTC urges ATP to carefully consider the impact on Trail users that the different crossings will have. When we engage the community and Trail users—which we do regularly—we always hear how much they value the peaceful, nature-focused experience they have on the Trail. Preserving this environment is very important to TTC.

With the caveat that we do not have very detailed information, it appears to TTC that the Trinity crossing would have less impact on the daily experience of a Trail user than the South 1st crossing would. Regardless of whether the line is at grade or elevated, it is hard to imagine how a train running over or through the open spaces of Auditorium Shores would not diminish one's experience there. On the other hand, a crossing at Trinity would involve crossing the Trail on the south side of the Lake somewhere in the former Austin



BOARD OF DIRECTORS

Andy Austin RETIRED UNITED STATES MAGISTRATE JUDGE CHAIR

Mike Shaw R BANK TREASURER

Tara Shaikh TARA SHAIKH LAW SECRETARY

Claire Hempel DESIGN WORKSHOP CHAIR ELEGT

Zach Hunter ARTIS PAST CHAIR

Leah Bojo DRENNER GROUP

Cara Caulkins CARA CAULKINS COMMUNICATIONS

Ryan Coaxum GUARANTY BANK & TRUST

Alejandro Delgado TEXAS EDUCATION AGENCY

Lisa Fritsch DELL TECHNOLOGIES

Sandra Gonzalez HID GLOBAL

Matt Harriss BUTLER FAMILY INTERESTS

Ashley Jones AQUILA COMMERCIAL

Kevin Lanza UTHEALTH SCHOOL OF PUBLIC HEALTH

Mike Marin BOULETTE GOLDEN & MARIN LLP

Jim Matoushek

Muna Mitchell FREESE AND NICHOLS

Chris Ragland RAGLAND HOLDINGS LLC

Brad Stein

Scott Thomas CIRRUS LOGIC, INC

Chris Whitaker HORIZON BANK American-Statesman site. Because that site is not yet constructed, it will be much easier to consider and accommodate the Trail environment in that crossing. On the north side, given the grade differential from the street to the Lake at this point, the rail line will have to be elevated significantly above the Trail here, mitigating negative impacts.

In summary, for all of the reasons set out above, TTC encourages ATP to have the light rail line cross Lady Bird Lake at the Trinity Street location. We appreciate ATP taking the time to present the options to TTC, and taking into account TTC's views. We remain ready to provide any additional input ATP would like to receive, and look forward to working with ATP as the Project Connect plan gets built out.

iidi Anderson

Heidi Anderson, CEO The Trail Conservancy



May 10, 2023

To: Greg Canally Austin Transit Partnership Executive Director

Dear Mr. Canally:

On behalf of the Downtown Austin Alliance, we are submitting our comments on the updated light rail implementation plan options. Project Connect is a transformational project for downtown—one that will not only enhance mobility, but also make downtown more vibrant and accessible for years to come. After the release of the updated light rail options on March 21, the Downtown Austin Alliance assembled an ad-hoc committee consisting of board members, stakeholders, and property owners adjacent to proposed alignment options. After five meetings that focused on traffic impacts, garage access, street vibrancy, safety, and connections to downtown amenities, our ad-hoc committee recommended the following comments that were approved by our Board of Directors on May 10<sup>th</sup>.

Our guiding principles were centered on creating a safe, welcoming and vibrant downtown experience. One that minimizes traffic impacts, expands connections to downtown's many destinations and offerings, maintains local access for existing and planned properties, and ensures that the transit system supports the large volumes of existing and future development in downtown.

With those principles in mind, we recommend the 38<sup>th</sup> Street to Yellow Jacket alignment ideally with an extension to 45<sup>th</sup> Street while continuing to identify creative sources of funding for extensions including the airport. Inclusion of adequate park and ride facilities at the terminus of each of the lines is essential. We also strongly recommend the light rail to cross Lady Bird Lake at Trinity Street and include one additional station in the vicinity of Wooldridge Square and the Sweatt Travis County Courthouse. Additionally, we ask for a feasibility study of constructing underpasses at Cesar Chavez/Trinity and/or Guadalupe/15<sup>th</sup> Street to mitigate future traffic impacts. We strongly urge Austin Transit Partnership, City of Austin and Capital Metro to explore

> The Downtown Austin Alliance mission: To create, preserve and enhance the value and vitality of downtown Austin.

creative financing options for an airport station, or at a minimum to acquire the right of way in the first phase.

Below we have outlined each element with more detailed analysis and comment. Also, we included detailed maps showing current and future development patterns for your review.

### On-Street Light Rail with a Trinity Crossing (see appendix A):

A dedicated on-street light rail alignment provides users with direct access to what makes downtown Austin a premier destination for residents and visitors. We believe that a partial underground or elevated alignment moves people either through downtown or away from street amenities such as restaurants, hotels, and music venues. As currently proposed, the elevated and partially tunneled options have no benefits and many impacts to downtown properties, parks and retail districts. Additionally, our analysis of current and planned development (office, retail, residential, and hotel units) estimates more than 10 million square feet of office and retail and over 10,000 hotel and residential units. Connecting our transit system to this emerging center of downtown, and to the existing Downtown Station, Convention Center, Waterloo Greenway, the Rainey District, future IH-35 Caps and the South-Central Waterfront is critical.

### Station near Wooldridge Square (see Appendix B):

As currently proposed, the distance between the Congress and 15<sup>th</sup> Street stations is approximately one mile. We recommend adding an additional station in the vicinity of Wooldridge Square and Sweatt Travis County Courthouse. This would lessen the distance between the Congress and 15<sup>th</sup> Street stations to less than half a mile and would provide much needed access to courthouses (federal and state), Austin Community College, Pease School redevelopment, Austin History Center, the Paramount and the Old Bakery. It would also facilitate eastwest transfers to frequent bus routes at 7<sup>th</sup>/8<sup>th</sup> Streets, providing potential congestion relief at Republic Square.

### Traffic Impacts:

We strongly urge you to continue to fully evaluate the traffic impacts associated with the preferred option and offer solutions that can mitigate the impacts. One solution we urge you to study is the feasibility of an underpass at Cesar Chavez/ Trinity and/or at 15<sup>th</sup> Street/Guadalupe. Per City of Austin staff traffic estimates, these two intersections would see much longer traffic delays (greater than 45 seconds).

### Airport Station:

We understand and share the viewpoint that ridership in Phase I is the highest priority for long-term success, yet we believe that there may be creative financing opportunities to build the Airport connection. We encourage you to explore creative funding mechanisms to complete an airport station, working with the Federal Aviation Administration, Austin-Bergstrom International Airport and others. At a minimum, acquisition of the right of way to the airport should be obtained to ensure the connection in future phases.

With the advancement of the on-street option, the design of the street, stations and public spaces is critical. We want to ensure that opportunities are leveraged to their fullest potential, including the creation of public-private partnerships and design with people and programming in mind to create iconic transit streets and stations. Amenities necessary to operate safe, convenient and welcoming transit stations (including but not limited to security, public restrooms, wayfinding and drinking fountains) should be integrated. The design should enhance and bolster downtown's existing buildings, creative culture, parks and public spaces, local businesses and street vitality. We ask that you involve us early and continuously through a partnership to develop the design for downtown streets and stations as well as to plan for long-term programming and activation strategies.

We appreciate the process and effort undertaken by the staff from Austin Transit Partnership and the City of Austin in advancing us to this critical decision point. The team was responsive, active and engaged with our organization and members of the downtown community. All considered; however, we have had limited time to thoroughly review all information and data requested especially traffic analysis and impacts, thus our feedback and recommendations may alter as more information becomes available during future studies and design. Most importantly, we want to remain fully involved in assisting as a partner as Project Connect proceeds.

Sincerely,

Jeff Howard, Chair Downtown Austin Alliance

Dewitt Peart, President & CEO Downtown Austin Alliance

CC: Austin City Council Capital Metro Board of Directors Austin Transit Partnership Board of Directors Lindsay Wood, EVP of Engineering & Construction, Austin Transit Partnership Peter Mullan, EVP of Architecture & Urban Design, Austin Transit Partnership

### APPENDIX A DEVELOPMENT ALONG TRINITY ALIGNMENT

#### MAP LEGEND

Grade Rail Potential Light Rail Segment

Existing MetroRail

Existing Buildings

Recently Completed Development

Under Construction Development

Proposed Development



**RESIDENTIAL** 3,000 units Existing 2,244 units Under Construction 4,579 units Planned



4,350 units Existing 240 units Under Construction 1,531 units Planned

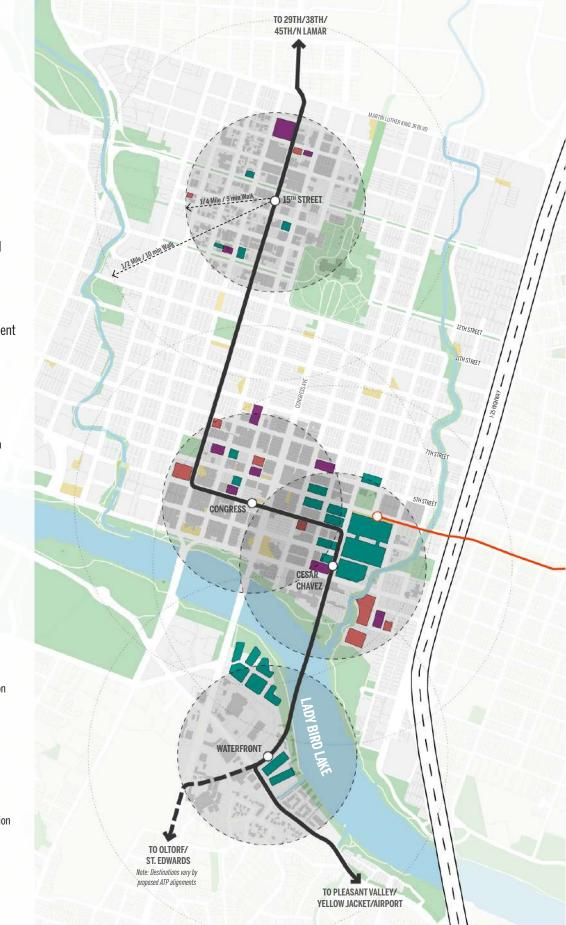


630,000 sq. ft Existing 54,000 sq. ft Under Construction 345,000 sq. ft Planned



1.7 million sq. ft. units Existing 2.3 million sq. ft Under Construction 6.9 million sq. ft Planned





## APPENDIX B WOOLDRIDGE STATION CONNECTIVITY

